2024 ANNUAL NEWSLETTER



Kiewa Groundwater Management Area

The Kiewa Groundwater Management Area (GMA) extends from the Bogong High Plains to Wodonga, including the Kiewa River, Yackandandah and Running Creek catchments – *refer map overleaf*.

Groundwater resources in the GMA are managed under a Local Management Plan that was approved in 2014 (the Plan).

Groundwater licence volume and use

There is currently 3,095.0 megalitres per year (ML/yr) of groundwater licence entitlement volume (licence volume) in the GMA. The majority of volume is held in the Kiewa Valley Zone (Table 1).

Table 1. Licence volumes and use for 2023/24

Management zone	Licence volume (ML/yr)	Recorded use (ML)
Kiewa Valley Zone	2,356.9	363.6
Running Creek Zone	415.0	42.1
Yackandandah Zone	323.1	22.1
Total	3,095.0	427.8

Recorded use in the GMA in 2023/24 was 427.8 ML, or 14 per cent of the total licence volume. This was 75.0 ML more than the volume used in 2022/23 (355.8 ML).

Licence transfers

Licence holders may transfer licence volume on a temporary or permanent basis within or between management zones in the GMA, provided that the zone caps documented in the Plan are not exceeded.

There were no permanent or temporary transfers in the 2023/24 water year.

Groundwater levels

Groundwater levels are monitored across the GMA in state observation bores – refer map overleaf for locations. For all groundwater levels and data please visit https://data.water.vic.gov.au/

Groundwater levels recorded at a monitoring site in Gundowring show a response to seasonal rainfall (Figure 1).

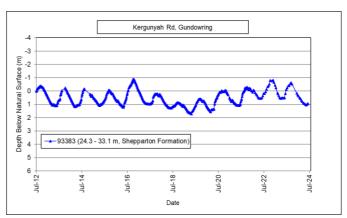


Figure 1. Groundwater level at Gundowring, since July 2012

Groundwater levels recorded at a monitoring site in Yackandandah also showed a seasonal response to rainfall (Figure 2).

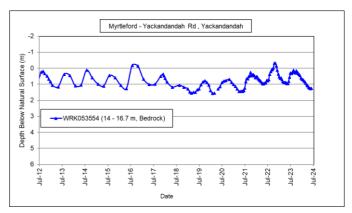


Figure 2. Groundwater level at Yackandandah, since July 2012

Licence compliance

In 2023/24, there were no prosecutions or convictions relating to groundwater in the GMA.GMW has a zero-tolerance approach to unauthorised take of non-urban water. Relevant actions, if required, are taken in accordance with GMW's Risk-Based Compliance and Enforcement Framework.

Please visit <u>www.gmwater.com.au/compliance</u> for more information.

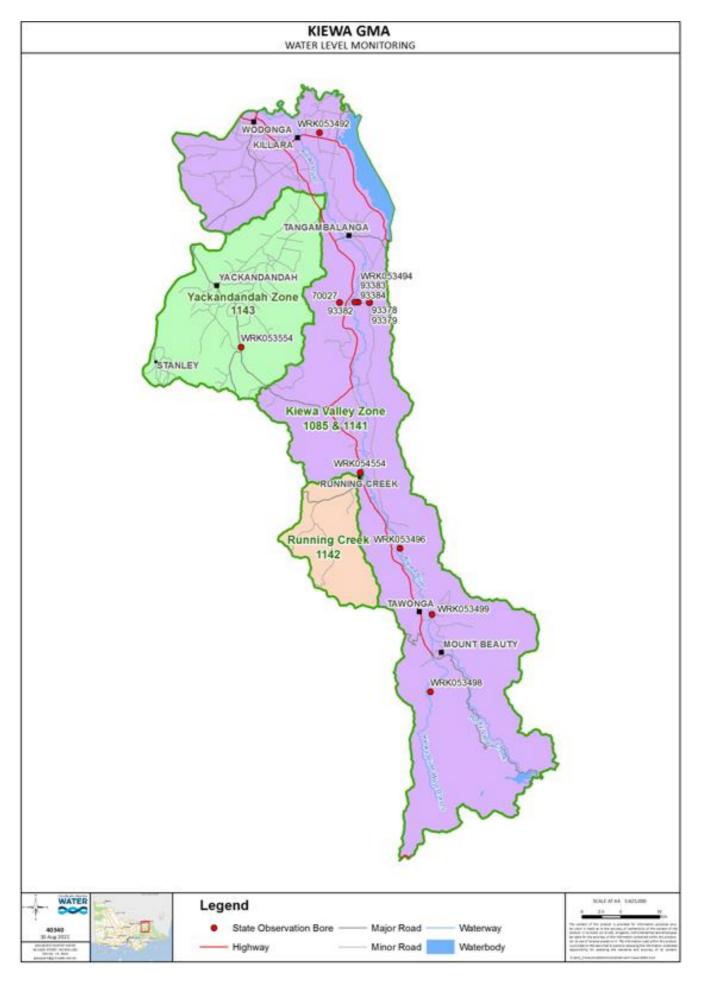
Where can I get more information?

You can download a copy of the Local Management Plan from the GMW website, <u>www.gmwater.com.au</u> or phone GMW on 1800 013 357.

September 2024; A4892035



OFFICIAL



September 2024; A4892035